


Grid Reference: E:496197, N:307781, Elevation: 81m Aod, Direction Of View: South East Camera Elevation: 1.5m Above Ground Level. Distance From Nearest Edge Of Proposed Development Site: Adjacent





TYPE 1 Annotated Baseline Photography


and TYPE 2 LSS 3D Model Views


FELSTONE CONSULTING

Ketton Grange Top Quarry
PROJECT

Proposed Extensions

DRAWING TITLE
Viewpoint 9
DATE Reference
Sep 2023 KE-LVIA-29






FELSTONE CONSULTING

Ketton Grange Top Quarry

Proposed Extensions



Grid Reference: E:496197, N:307781, Elevation: 81m Aod, Direction Of View: South East Camera Elevation: 1.5m Above Ground Level. Distance From Nearest Edge Of Proposed Development Site: Adjacent








Ketton Grange Top Quarry

Proposed Extensions









Ketton Grange Top Quarry

Proposed Extensions